

0.5%

6

1872 residents (2022) in 659 households (2021

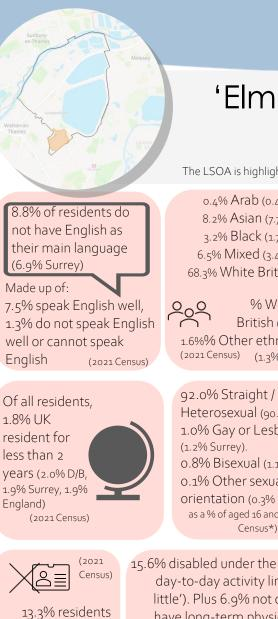
Census)

11.2%

9.1%

64.0%

8.2%



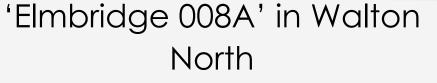
do not hold a

(5.6% D/B, 7.6%

Surrey, 13.2%


England)

passport



The LSOA is highlighted within the ward (outlined)

Allowance for 9.8% of over 655 (Aug-22).



'D/B' = District/Borough. This neighbourhood is in Elmbridge.

Visit the Surrey-I website to make sure you have the most recent version of this infographic or email us at: surreyi.helpdesk@surreycc.gov.uk



Surrey-i SURREY				
COUNTY COUNCIL				Sunbury- onThames
		'Elmbridge 008A' in Walton		
Index of Multiple Deprivation (IMD, 1st = most 2019) ranks within Surrey (out of 709): 'deprived'				
2019) Tanks within Johrey (out of 709). acpined		North		
28th Overall Deprivation. 117th Health & Disability.		The LSOA is highlighted within the ward (outlined)		
6th Income. 8th Employment.	76th Crime. 516th Barriers to Housing &			Barren Barr
48th Education, Skills &	Services.	Sectors with the most local jobs (2022)	18.4% adults have	
Training.	580th Living Environment.	57.1% health, 11.4% construction,	no qualifications (10.8% D/B, 12.9%	Occupations of residents (2021 Census)
46.6% households were not classified as deprived in any dimension (employment, education, housing, or health) (62.0% in D/B, 57.1% Surrey). (2021 Census)			Surrey, 18.1% England)	11.4% higher managerial, admin. & prof. (25.9% D/B, 20.2% Surrey),
			(2021 Census)	20.5% lower managerial, admin. & prof. (24.5% D/B, 23.6% Surrey), 11.7% intermediate (10.5% D/B, 12.2% Surrey),
5.0% of households deprived in three dimensions.		10.6% households are 'overcrowded' (4.0% D/B, 4.0% Surrey) & 9.1% of households have overcrowded bedrooms (2021 Census)		9.7% small employers and own account workers (12.7% D/B, 11.9%
				Surrey), 5.4% lower supervisory and technical \bigotimes
12.1% of all children are in absolute low-income families (5.0% in D/B, 6.9% in Surrey, 15.6% in England)		(3.1% D/B, 4.1		(3.1% D/B, 4.1% Surrey),
54.0% of which are in lone parent families.		43.0% of housing is social rented (10.0% in D/B, 11.4% Surrey). 15.8% is private rented – private landlord or letting agency (16.0% in D/B, 14.9% Surrey).(2021 Census)		14.4% semi-routine (6.9% D/B, 8.4% Surrey), 13.1% routine (5.2% D/B, 6.8% Surrey).
36.5% of which are in out of work families.				
				168.8 overall crime offences per 1,000 people (94.0 in D/B, 100.9 in Surrey, 131.3 in England)
Youth unemployment: 7.9% of 18-24s are in receipt of Universal Credit or Jobseeker's Allowance		establishments (i.e. prisons, care homes,	15.8% land = a	18.7 anti-social behaviour (13.0 in D/B) 1.5 burglary (13.0 in D/B)
G	(3.0% in D/B, 2.70.0% Surrey)	hospitals, hotels, university halls, religious	, 36.9% land =	84.9 violent crime and sexual offences (31.0 in D/B)
Adult unemployment: 4.2% of all adults are in receipt of UC or JSA (2.0% in D/B, 2.2% Surrey)		(1.0% in D/B, 2.3% Surrey) (2021 Census)	residential gardens,	1.1 robbery (o.o in D/B) 5.3 vehicle crime (9.0 in D/B)
(May 2024)		17.0% of households do not have	6.2% land =	(Mar-2023 to Feb-2024) 16.6 criminal damage (7.0 in D/B)
10.4% pensioners are in p (7.0% in D/B, 6.1% in Surrey)	00verty (Nov 2023)	access to a vehicle (11.0% D/B, 11.7% Surrey) (2021 Census)	community buildings,	5.9 drug crime (3.0 in D/B)
			4.9% land =	Estimated disease prevalence (2022/23) 12.4% high blood pressure (11.9% D/B, 13.5% Surrey) 9.6% depression (9.9% D/B, 11.9% Surrey)
	useholds were in fuel poverty in likely to have risen considerably	58% lower carbon footprint per (2021) person than the D/B average \Box	outdoor recreation,	12.4% high blood pressure (11.9% D/B, 13.5% Surrey)
	(8.0% in D/B)	(36% lower than England)	0.2% of land =	9.6% depression (9.9% D/B, 11.9% Surrey) 8.6% obesity (6.7% D/B, 8.8% Surrey)
1.1% of households are without central heating (1.0% D/B, 1.0% Surrey) (2021 Census)		0.0% households not connected to	forest, open land, &	5.9% diabetes (4.8% D/B, 6.0% Surrey)
		the gas network (10.0% in D/B) (2022)	water.	4.8% asthma (5.1% D/B, 5.8% Surrey)

(2022)

A

'D/B' = District/Borough. This neighbourhood is in Elmbridge.

1.0% Surrey) (2021 Census)

the gas network (10.0% in D/B) (2022)